

# Status of arsenic contamination in potable water in Chawngte, Lawngtlai district, Mizoram

John Blick<sup>1\*</sup>, Shikhar Kumar<sup>2</sup>, Vinod K. Bharati<sup>3</sup> and Shiva Kumar<sup>1</sup>

<sup>1</sup>Department of Geology, Mizoram University, Aizawl 796004, Mizoram <sup>2</sup>Department of Engineering Geology and Hydrogeology, RWTH Aachen University, 52056 Aachen, Germany <sup>3</sup>Department of Chemistry, Government Kolasib College, Kolasib 796081, India

Received 4 June 2016 | Revised 10 June 2016 | Accepted 19 June 2016

# ABSTRACT

Arsenic is a naturally occurring element found primarily in rocks, soil, water, and plants in the Indian sub-continent. Natural events, such as infiltration to water, dissolution of minerals from clay, and erosion of rocks, can release arsenic into water. Arsenic is usually found in inorganic forms in water, the most predominant form being arsenate [As (V)], with arsenite [As (III)] under some conditions. In organism, it bonds with carbon and hydrogen, forming organic arsenic. The contamination of groundwater by arsenic in Chawngte, Mizoram, India is likely to happen due to its sharing of a common land border with Bangladesh. Groundwater and rainwater are the most important supplementary sources of drinking water in region. Hence, residents of Chawngte are relying on tuikhurs (spring) and other natural sources. It has been observed that several number of tube wells, tuikhurs and hand pumps, exist in any cluster or community. Generally, not all tube wells and hand pumps in an area are affected by arsenic. Therefore, the immediate challenge is to find out the unaffected ones in the affected areas and commence routine monitoring in order to stop using the currently affected tube wells as soon as arsenic is detected. The physicochemical parameters like pH, EC, TDS, total hardness, total chlorides, iron and free chlorine are well within the acceptable limits for drinking water. Arsenic and turbidity are slightly higher than the acceptable limits but still within the permissible limit of 0.05 mg/l and 5 NTU respectively.

Key words: Arsenic; Chawngte; dissolution; water.

Corresponding author: Blick

Phone: : +91-8118910938

E-mail: <a href="mailto:shivamzu@gmail.com/johnblick0316@gmail.com/johnblick0316@gmail.com">shivamzu@gmail.com/johnblick0316@gmail.com</a>

#### INTRODUCTION

Arsenic is the 20th most common element in the earth's crust, and is associated with igneous and sedimentary rocks, particularly sulfidic ores. Arsenic compounds are found in rock, soil, water and air as well as in plant and animal tissues. Although elemental arsenic is not soluble in water, arsenic salts exhibit a wide range of solubility depending on pH and the ionic environment. Arsenic can exist in four valency states: -3, 0, +3 and +5. Under reducing conditions, the +3 valency state as arsenite (As<sup>III</sup>) is the dominant form; the +5 valency state as arsenate ( $As^{V}$ ) is generally the more stable form in oxygenized environments.<sup>1,2</sup> From the available reports<sup>3,4</sup> it has been noticed that most of the arsenic affected floodplains in Asia are by the side of the rivers that originate in the Himalayas or Tibet Plateau. Thus it is considered that Himalayas and surrounding mountains are potential sources of arsenic bearing minerals. Because the north-eastern hill states are part of the Himalayan mountain range, we anticipated finding groundwater arsenic contamination in the Newer Alluvium (Holocene) of the Surma.

The quality of water has been continuously declining globally in general and in developing countries in particular, due to natural and anthropogenic processes.<sup>5,6</sup> Drinking water is derived from a variety of sources depending on local availability: surface water (rivers, lakes, reservoirs and ponds), groundwater (hand pumps and seepage) and rain water. Amongst the three, rain water is the purest and ready to use. As it contains no mineral impurities etc. may not be recommended for domestic use. The surface and sub-surface water in fact get time to interact with the rocks, soils, organisms and all possible means on the earth as well as below the earth surface. As a result, the water becomes good enough with inclusion of requisite minerals required and good for health to human beings. In this process, sometimes water is also being recipient of some toxic content in form of heavy metals such as viz. cadmium, arsenic, nickel, etc. Presence of arsenic as major toxic components

in groundwater has been established in the neighboring states of Assam, Tripura, Manipur and also in Bangladesh. However, it is first time reporting of arsenic from the territory of Mizoram from the localities bordering Tripura and Bangladesh.

Our drinking water today, far from being pure, contains some two hundred deadly commercial chemicals. Therefore, the demand of fresh water has to be fulfilled from its indigenous resources. Agricultural activities in the past decade have shown presence of toxic biochemical, pesticides and insecticides for agricultural productivity. This has led to the problem of Arsenic contamination, endosulfan and various water borne diseases. Hence, a township at remote location in Mizoram has been selected for present study which is situated at neighboring of Bangladesh.

The study area 'Chawngte' lies in the western parts of Lawngtlai district and its exact location is 22°37'10" N and 92°38'11" E. It is situated on international border with Bangladesh and having a distance of 34 km towards west from district headquarters Lawngtlai. Under these circumstances, it seems mandatory to explore various potable sources in the state for their suitability to potable water standards established by Bureau of Indian Standards (BIS) and World Health Organization (WHO). The objectives of the present work are to establish physicochemical characterization of all possible potable water sources and to demarcate water sources which are not within recommendation of BIS and WHO in order to optimize the health condition of the resident of the study area.

#### **MATERIAL AND METHOD**

The studies were conducted at Chawngte, Lawngtlai District, Mizoram, India (Fig. 1). The samples were collected in the post-monsoon season from the selected locations. These samples have been taken for detailed hydrological and hydro geochemical investigations. Out of 10 samples, 4 samples are from tuikhur, 3 samples are from well and 3 samples are from hand

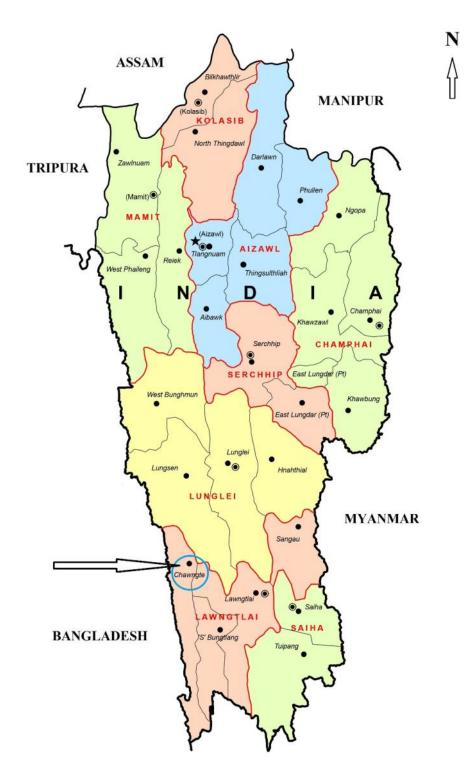


Figure 1. Map of Mizoram showing the study area (arrow head).

pumps. Sampling was performed according to the recommendations of the APHA, AWWA and WEF.7 Various sources of potable water were identified during the survey of study area. Water samples were collected in a wide mouth bottle (tarson bottle), washed with distilled water and again rinsed with representative water samples. Water samples were analyzed in situ to find out the physico-chemical properties like pH, turbidity, total dissolved solids (TDS), electrical conductivity (EC), total hardness (TH), total chlorides (TC), total iron (Fe), free chlorine (FC), nitrate and arsenic. Digital instruments made by 'Eutech Instruments' were used to test pH, total dissolved solids and electrical conductivity. Total hardness, total chlorides, total iron, total chlorine and nitrate were measured using the water testing kit made by Transchem Agritech Limited. Turbidity values of the samples were measured using the Digital Nephelo Turbidity Meter-132 (systronics) using formazine as standard. Arsenic concentration was measured using an arsenic test kit made by Merckoquant Chemicals, Germany.

# **RESULT AND DISCUSSION**

Results of all the potable sources in the study area have been classified into physical and chemical properties and presented in the Table 1 and table 2 respectively. It can be seen that the pH varies from 6.0-7.2 (Fig. 2A), which are found to be well within the acceptance limit for drinking water (6.5-8.5) as specified by the  $BIS^8$ and WHO.<sup>9</sup> Electrical conductivity varies from a minimum of 110  $\mu$ S/cm to a maximum 220  $\mu$ S/ cm. The EC values are generally higher for Tuikhur water in comparison to the hand pump. Conductivity can be regarded as a crude indicator of water quality for many purposes, since it is related to the sum of all ionized solutes or total dissolved solid (TDS) content. The Total Dissolved Solids varies from a minimum of 80 mg/1 to a maximum of 360 mg/1. Higher values of TDS may be attributed mainly to geochemical rock-water intercalation in the area, which adds a number of electrolytes to the water bodies.<sup>10</sup>

The desirable limit of TDS in drinking water is 500 mg/l. For turbidity, it is observed that all the values of the stations have slightly higher than the desirable limit but still within the permissible limit of 5NTU. The total hardness varies from 60 to 110 mg/l (Fig. 2B). Its desirable limit is 200 mg/l and permissible limit is 600 mg/l. Depending on pH and alkalinity, hardness above about 200 mg/l can result in scale deposition, particularly on heating. Soft waters with a hardness of less than about 100 mg/l have a low buffering capacity and may be more corrosive (WHO 2003).

The concentration of chloride in all the stations (Fig. 2B) – TKW, WLW and HPW samples are much lower (40-100) than the desirable limits value of 250 mg/l prescribed by BIS as well as WHO. Chloride concentration above 250 mg/l can produce a distinct taste in drinking water. Where chloride content is known to be low, a noticeable increase in chloride concentrations may indicate pollution from sewage sources.

The amount of free chlorine present in various stations varies from 0.1-0.3 mg/l. Low values of Free Chlorine are obtained in TKW-4, WLW-7 and HPW-9, high values are in TKW-1 and HPW-8. However, the values are found to be well within the desirable limit. The free chlorine, which is the chlorine available to inactivate disease-causing organisms, and is thus a measure used to determine the potability of water. The total iron content for various stations varies from trace to 3 mg/1. The Environmental Protection Agency (EPA) considers iron as a secondary contaminant, which means it does not have a direct impact on health. The Secondary Maximum Contaminant Level set out by the EPA is 0.3 mg/l, but this is merely a guideline and not a federal standard. Typically around 15 mg/L, Idaho's well water does contain quite high amounts of iron, but the level is still not enough to cause physical harm.<sup>11</sup> Trace/no nitrate is present in all the stations. The low concentration of nitrate is mainly due to less use of nitrogenous fertilizers as it is derived mostly from residual chemical fertilizers applied to agricultural land

Location	рН	EC	TDS	Turbidity
TKW-1 Kamalanagar South	6.4	160	130	4
TKW-2 Kamalanagar-I	6.0	220	140	5
TKW-3 Chawngte-L	7.1	180	80	5
TKW-4 Santinagar Village	6.0	190	190	4
WLW-5 Chawngte-C	6.0	180	240	3
WLW-6 Kamalanagar-II	6.2	170	360	4
WLW-7 Kamalanagar-III Rest House	7.1	140	360	5
HPW-8 Chawngte-L	6.5	180	290	5
HPW-9 Chawngte, S.D.O Office	7.2	110	170	3
HPW-10 Chawngte-P	6.7	130	350	4
Permissible limits	6.5-8.5	600	500	
Permissible limits	6.5-8.5	2000	2000	5

Table 1. Water analyses results (physical characteristics).

\*TKW= Tuikhur; \*WLW= Dug well; \*HPW= Hand pump

Location	Total Hardness mg/l	Total Chlorides mg/l	Free Chlorine mg/l	Total Iron mg/l	Nitrate mg/l	Arsenic mg/l
TKW-1 Kamalanagar South	105	80	0.3	0.1	Trace	0.03
TKW-2 Kamalanagar-I	90	80	0.2	Trace	Trace	0.02
TKW-3 Chawngte-L	90	40	0.2	0.1	Trace	0.01
TKW-4 Santinagar Village	110	60	0.1	0.2	Trace	0.05
WLW-5 Chawngte-C	105	80	0.2	Trace	Trace	0.05
WLW-6 Kamalanagar-II	60	100	0.2	0.1	Trace	0.03
WLW-7 Kamalanagar-III Rest House	75	85	0.1	0.2	Trace	0.02
HPW-8 Chawngte-L	90	80	0.3	0.5	Trace	0.01
HPW-9 Chawngte, S.D.O Office	75	60	0.1	2	Trace	0.02
HPW-10 Chawngte-P	90	80	0.2	3	Trace	0.01
WHO Permissible limits	500	200		0.1	50	0.05
BIS Permissible limits	600	1000	1.0	0.3	45	0.05

\*TKW= Tuikhur; \*WLW= Dug well; \*HPW= Hand pump

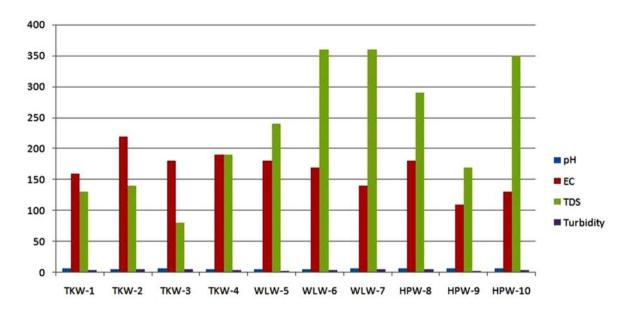


Figure 2A. Plot of physical data (pH, electrical conductivity, total dissolved solids & turbidity).

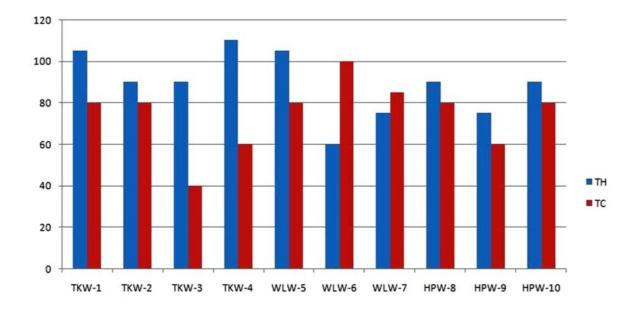


Figure 2B. Total hardness vs total chlorides.

## Blick et al.

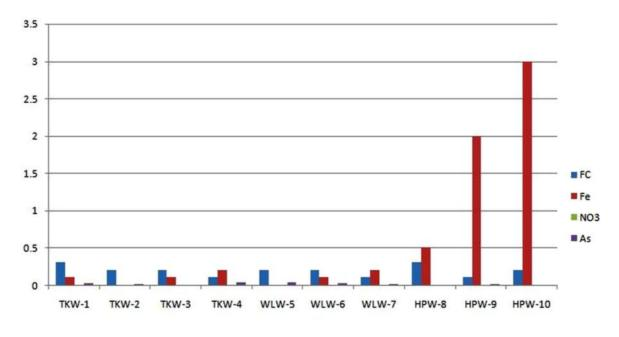


Figure 3. Plot of chemical data (free chlorine, iron, nitrate & arsenic).

to increase productivity.<sup>12,13</sup> The amount of As concentration of 0.01 mg/1 (acceptance limit) is obtained in three stations viz. TKW-3, HPW-8 and HPW-10, while in TKW-4 and WLW-5 it exceeds the acceptance limit obtaining a value of 0.05 mg/1 (Fig. 3). Drinking water can be contaminated with inorganic arsenic by either through wind-blown dust in mining areas, leaching of or run off from soil, dissolution of rocks, minerals and ores during rock-water interaction.

### CONCLUSION

Based on the norms of the Bureau of Indian Standards (BIS) IS 10500-2012 and WHO, the physico-chemical parameters like pH, electrical conductivity, total dissolved solids, total hardness, total chlorides, iron and free chlorine are well within the acceptable limits for drinking water. Arsenic and turbidity are slightly higher than the acceptable limits but still within the permissible limit of 0.05 mg/1 and 5 NTU respectively. From the above parameters, all the tuikhur, hand pumps and well are fit to serve as water source for domestic purposes.

#### REFERENCES

- Boyle RW & Jonasson IR (1973). The geochemistry of arsenic and its use as an indicator element in geochemical prospecting. *Geochem Explor*, 2, 251–296.
- Pandey PK, Yadav S, Nair S & Bhui A (2002). Arsenic contamination of the environment: A new perspective from central-east India. *Environ Int*, 28, 235–245.
- Chakraborti D, Sengupta MK, Rahman MM, Ahamed S, Chowdhury UK, Hossain MA, Mukherjee SC, Pati S, Saha KC, Dutta RN, Zaman QQ (2004). Groundwater arsenic contamination and its health effects in the Ganga-Meghna -Brahmaputra plain. *Environ Monit*, 6, 74–83.
- Nickson R, McArthur JM, Shrestha B, Kyaw-Myint TO & Lowry D (2005). Arsenic and other drinking water quality issues, Muzaffargarh District, Pakistan. *Appl Geochem*, 20, 55–68.
- Carpenter SR, Karaco NF, Corell DL, Howarth RW, Sharpley AN & Smith VH (1998). Non-point pollution of surface water with phosphorus and nitrogen. *Ecol Appl*, 8, 559–568.
- Chen J, Wang F, Xia X & Zhang L (2002). Major element chemistry of the Changjiang (Yangtze River). *Chem Geol*, 187, 231–255.

- APHA, AWWA, & WEF (2005). Standard Methods for the Examination of Water and Waste Water Analysis. 20th Edition. American Public Health Association, Washington, DC.
- 8. BIS (IS: 10500: 2012). Specification for Drinking Water. Bureau of Indian Standards, New Delhi.
- WHO (2003). *Hardness in drinking-water*. Background document for preparation of WHO Guidelines for drinking-water quality. Geneva.
- Gupta S, Mahato A, Roy P, Datta JK & Saha RN (2008). Geochemistry of groundwater Burdwan District, West Bengal, India. *Environ Geol*, 53, 1271–1282.
- Colter A & Mahler RL (2006). Iron in drinking water. PNW, 589, 1–2.
- 12. Basu KN, Padmalal D, Maya K, Sareeja R & Aurn PR (2007). Quality of surface and groundwater around tile and brick clay mines in Chalakudy river basin, southwestern India. *Geol Soc India*, **69**, 279–284.
- Kumar S, Bharti VK, Singh KB & Singh TN (2010). Quality assessment of potable water in the town of Kolasib, Mizoram (India). *Environ Earth Sci*, 61, 115–121.